

Did you know?

→ THE «BATELLERIE DE L'ALLIER»

Jumeaux and Brassaget are two sites that bear witness to the Allier's boating industry, flourishing from the 17th to the 19th centuries. In Jumeaux, the marine carpenters used wood from the forests of the Liuradois to build the sapinieres, flat-bottomed boats that went down the river Allier, the Loire and then the Seine to deliver coal, wood, wine and other products to the capital. In 1787, 2,000 sapinieres were manufactured in Jumeaux. In Brassaget, where the bargemen and water merchants lived, 323 men of the river are counted in 1795.

→ SAINT-JEAN-SAINT-GERVAIS CHURCH

The church is perched on a narrow granite spur surrounded by deep valleys and woods. It was donated in the 11th century to the Benedictine abbey of Sauxillanges which founded a priory. Dated from the 12th century, the current building was later remodelled. A Romanesque portal opens to the south, protected by a wide gothic porch with arcades and ribbed vault, called a ganivelle. The recent restoration restored its original bell-tower-wall. The site now houses the church, the remains of the presbytery and the old school that became the town hall. Its only permanent inhabitants were the parish priest, the teacher and their entourage.


CONTACT

04 73 89 15 90

Hiking guide

Saint-Jean-Saint-Gervais

Starting point : Jumeaux






Ressentez-Vibrez-Savourez






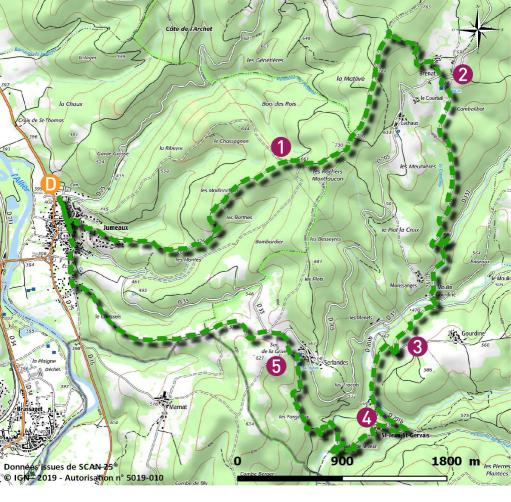












- Starting point In front of the church go to the right then to the left by the rue d'Esteil, 80 m further on follow the rue de Cros on the right, then go up by the chemin des Montes. In front of the allotment turn left (view of the village of Jumeaux and the hillock of Nonette). Allow the roads to the right and at the end of the allotment go up to the left. Ignore the first path on the right and go up to the kennel. Continue the ascent without taking into account the paths on either side until the crossroads under the high voltage line.
- 1 Continue straight ahead and take the first track on the left. Leave the path on the right and go down to the T-junction, continue to the left on a wide path. At the crossroads go straight ahead, ignoring the paths to the left and right until you reach the intersection (stele). Go down to the right until you reach the hamlet of Brenat. Go down to the right until you reach the road.
- Continue opposite on the unpaved road (on the right refuge for birds of prey) continue in the undergrowth until you reach the road. Go to the right and immediately to the left below the road. At the D132, continue to the right until the crossroads.
- Turn left, cross the 2 bridges ((Moulin de Gourdine)) and turn right. Go up to the hairpin bend and down the path to the right until you reach the road. Continue on the left until you reach

the pond and after that go up on the left by the road. At the crossroads, continue to the right until Saint-Jean-Saint-Geruais (church and town hall).

- After going around the church go down the path (large cross). Continue the descent to the (())Moulin de Saint-Jean))) (respect private property). Go right, cross the stream on the footbridge. Turn right for 200 m and then go up the road to the left and after 50 m, turn left again (Roman road). Further up the hill, ignore the path on the left and continue until you reach the entrance of Serlandes.
- Turn left up to the road. Go left, then leave the road at the second road on the left (viewpoint on Jumeaux, the Puys chain, the puy de Dôme). At the fork turn right (beware 2 paths with green markings cross) go down to the village of Jumeaux. Turn right and continue straight ahead. Leave rue du Ruisseau on the left, continue rue des Aubettes, rue de la Liberté and then rue de l'Eglise to reach the starting point.

